


Cambridge International Examinations Cambridge International Advanced Subsidiary and Advanced Level

GEOGRAPHY

Paper 1 Core Physical Geography INSERT 9696/13 May/June 2018

1 hour 30 minutes



READ THESE INSTRUCTIONS FIRST

This Insert contains all the resources referred to in the questions.

This document consists of 4 printed pages.



[Turn over

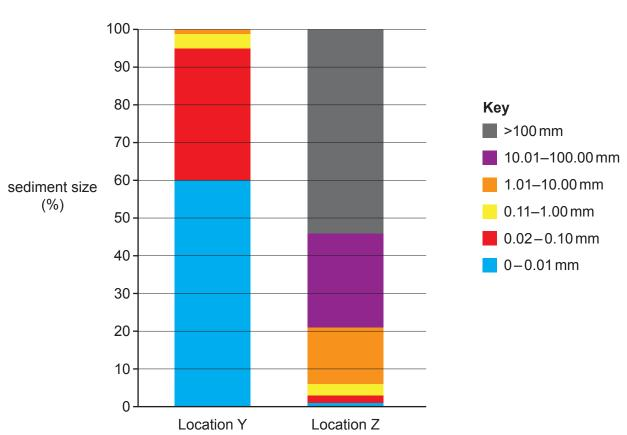
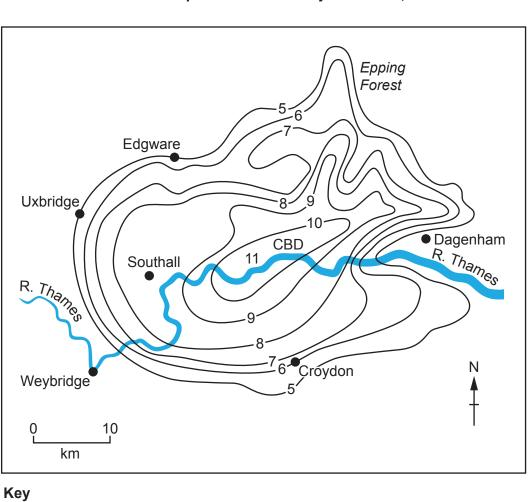


Fig. 1.1 for Question 1

2

Sediment size at two locations in a river





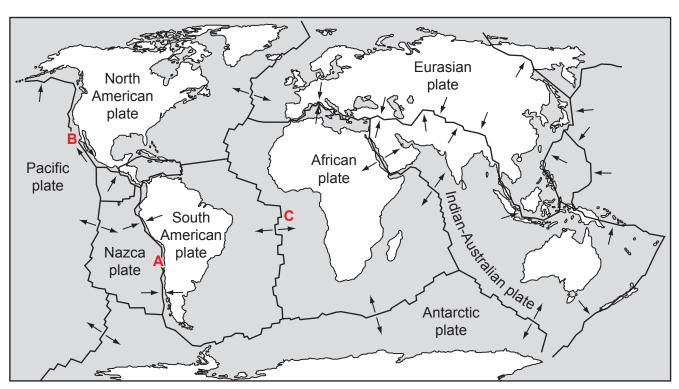
3





minimum temperature (°C)





Global distribution of major tectonic plate boundaries

Key

--- relative plate movement

Permission to reproduce items where third-party owned material protected by copyright is included has been sought and cleared where possible. Every reasonable effort has been made by the publisher (UCLES) to trace copyright holders, but if any items requiring clearance have unwittingly been included, the publisher will be pleased to make amends at the earliest possible opportunity.

To avoid the issue of disclosure of answer-related information to candidates, all copyright acknowledgements are reproduced online in the Cambridge International Examinations Copyright Acknowledgements Booklet. This is produced for each series of examinations and is freely available to download at www.cie.org.uk after the live examination series.

Cambridge International Examinations is part of the Cambridge Assessment Group. Cambridge Assessment is the brand name of University of Cambridge Local Examinations Syndicate (UCLES), which is itself a department of the University of Cambridge.